



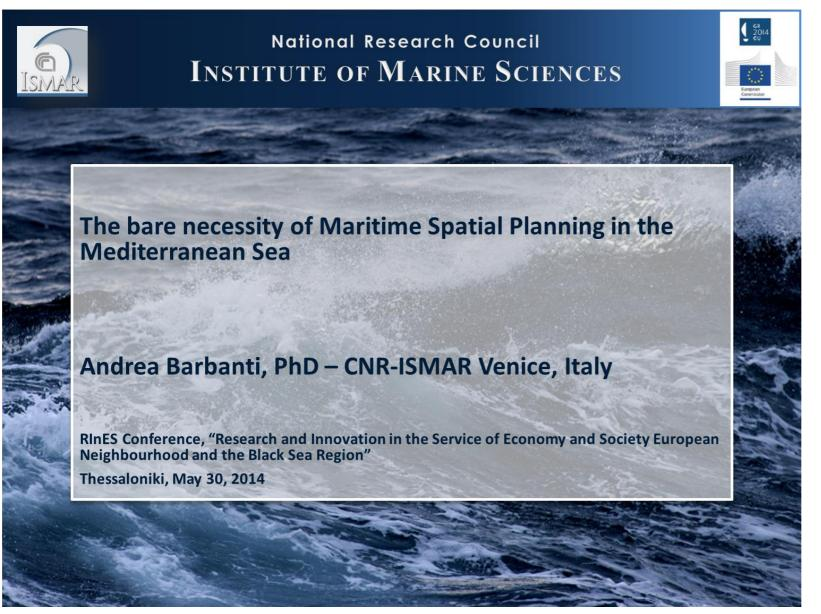
WestMED National Event – Italy

Italian National Hub and National Coordinator

Roundtable Maritime Spatial Planning (MSP)
Online | 25-26 June 2020

Andrea Barbanti, CNR-ISMAR, BlueMed-CSA, COI NFP MSPglobal Initiative - WestMED Pilot





This was in May 2014

Now, the question is:
was there and is there a

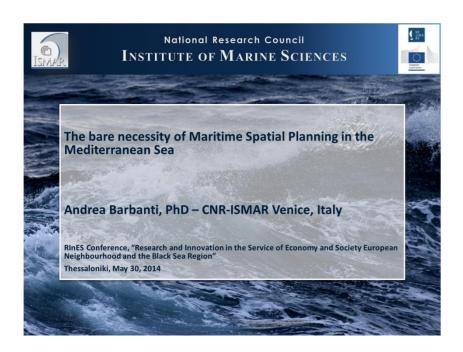
«BARE NECESSITY OF

MSP IN THE

MEDITERRANEAN

SEA»?

Benefits, added value, key enabler?





The easy answer may be:

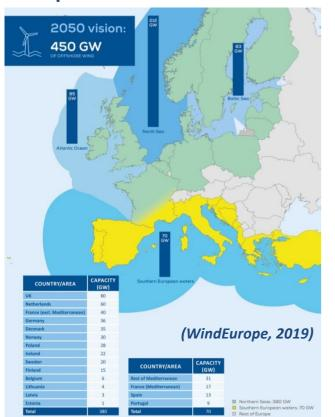
There is a necessity because we now have an obligation, i.e. we have the MSP Directive

How can MSP foster a sustainable blue economy in Italy?

Selected outcomes from the MSPglobal National Training in Italy, October 2019.

- ✓ Strategic thinking in the medium-long term, at national and transnational scale
- ✓ Raise awareness on potentials and risks, connect stakeholders, enhance social cohesion
- ✓ Harmonization and coexistence of sea and coastal uses
- ✓ Overexploitation of resources and reduction of single and cumulative impacts
- ✓ Room for innovative uses and technologies
- ✓ Reduce administrative burdens, encourage investments and improve governance

Space for wind farms, MRE, multi-use combinations





(Pharos4MPAs, 2019)



Quotidiano nazionale brettore: Fabio Tamburini

ENERGIA PULITA

Eolico, maxi parco a Rimini
Jacopo Giliberto — a pag. 15
www.datastampa.it

Eolico, a Rimini il maxi parco
da 1 miliardo in mezzo al mare

il Resto del Carlino

Parco eolico davanti alla costa Italia Nostra alza le barricate: «Questa è una mostruosità» RINNOVABILI OFFSHORE

Nascerà in Sicilia il primo parco eolico galleggiante del Mediterraneo

Investimento da 740 milioni di euro della danese Copenhagen Offshore Partners al largo di Marsala: tecnologia in espansione

di Elena Comelli



Space for aquaculture





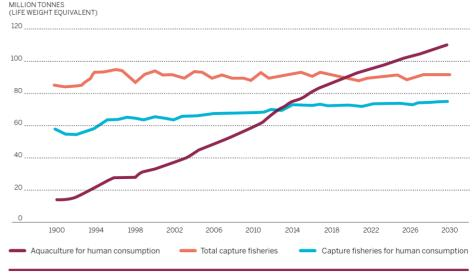
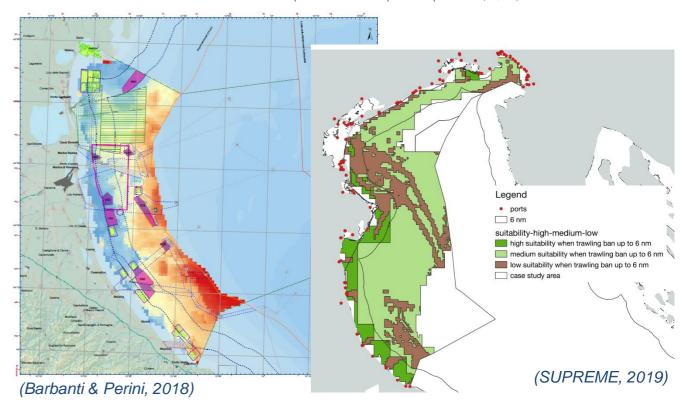


FIGURE I. World capture fisheries and aquaculture production (FAO, 2018)

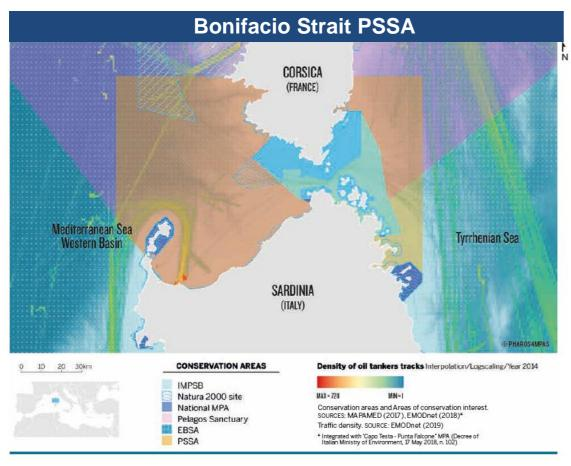
AZA: DEFINITION

An AZA is a marine area where the development of aquaculture is prior to other uses and which is dedicated to aquaculture, recognized by physical or spatial planning authorities that would be considered as a priority for local aquaculture development [34].

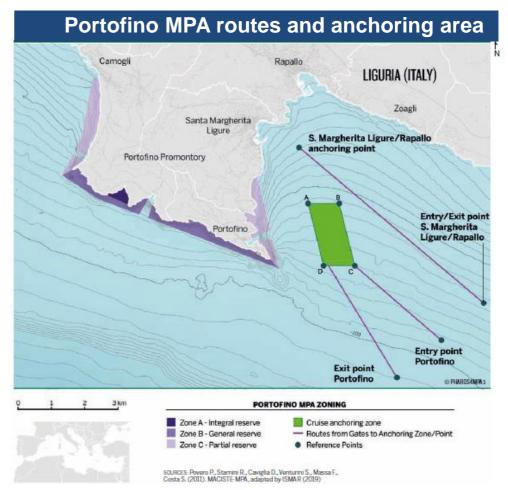
Marine sites with good productivity, minimum impact on the environment, best coexistence with other uses



Maritime transport and MPAs



Make use of PSSAs, ATBAs and TSSs to protect MPAs from the risks of maritime traffic accidents and reduce the chances of collisions with cetaceans

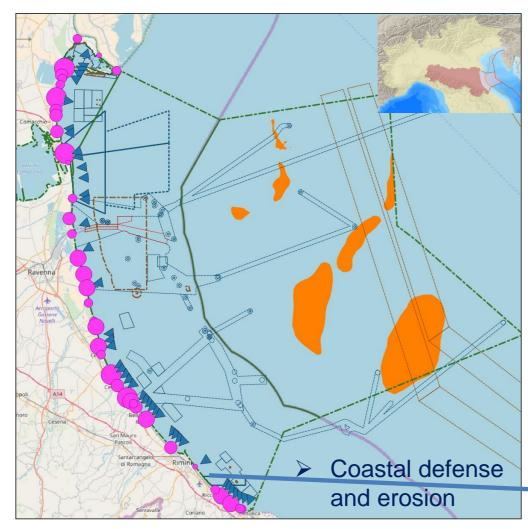


Set specific routes and anchorage zones for cruise ships to allow passengers controlled access to MPAs

Recommendations



LSI and coherence between terrestrial and maritime planning



(Barbanti & Perini, 2018)

Parco del Mare – Rimini (Italy)

Urban regeneration in coastal areas (15 km waterfront) combining tourism, landscape, coastal defence and CCA, wastewater management and bathing water quality



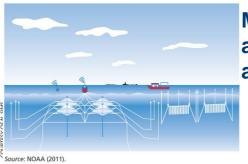




Future uses of our Seas







Multi-trophic and offshore aquaculture

Wave energy farms



Floating cities



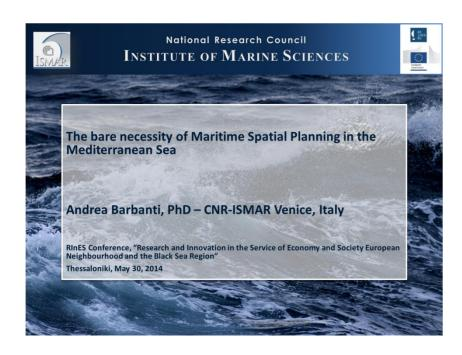
Multipurpose platforms



Artificial islands







The easy answer may be:

There is a necessity because we now have an obligation, i.e. we have the MSP Directive

The **real answer** is that the first MSP Plans (March 2021) are a great opportunity, not to be missed, despite, or precisely because, of these COVID times.

But just as a first step...

Thank you for your attention



www.bluemed-initiative.eu

andrea.barbanti@ismar.cnr.it

